# Township 9S, Range 40E SECTION 6

# Township 9S, Range 40E SECTION 6

Cliff Features



Photo: 1\_9\_06\_03

#### **Looking Northeast**

FEATURE TYPE: Cliff

**GEOMETRIC DIMENSIONS:** Length: 170 ft Height: 15 ft

LOCATION: Township: 9S Range: 40E Section: 6

HANDHELD GPS POINTS: Northing Easting Northing Easting

**4001**405084.842677825.07**4004**405160.262677789.00**4002**405043.912677800.57**4005**405105.182677777.88**4003**405123.232677772.12**4006**405090.692677780.94

SUBSTRATE: Sandstone

**EXPOSURE:** Southern facing slope

**DESCRIPTION OF FEATURE:** The cliff feature shown above has a hard sandstone/siltstone

face that rests at the top of a sandy silt slope. The solid rock face of the feature has pockets and crevices due to weathering and erosion. This feature is located adjacent to the Pearson Creek channel bottom. The exposed rock layer is approximately five feet thick. The pictures on the following page show

additional views of this feature.



Photo: 1\_9\_06\_04

# **Looking Northwest**



Photo: 1\_9\_06\_05

**Looking North** 



Photo: 1\_12\_06\_33

#### **Looking Northeast**

FEATURE TYPE: Cliff

**GEOMETRIC DIMENSIONS:** Length: 150 ft Height: 15 ft

LOCATION: Township: 9S Range: 40E Section: 6

HANDHELD GPS POINTS: Northing Easting

**7074** 404328.52 2675107.67 **7075** 404327.93 2675089.59 **7076** 404408.66 2675216.18

SUBSTRATE: Sandstone/siltstone

EXPOSURE: Southern facing slope

**DESCRIPTION OF FEATURE:** The cliff feature shown above has a hard sandstone/siltstone

face that rests at the top of a sandy silt slope. Voids exist beneath the solid rock face of the feature due to weathering and

erosion.



#### **Looking East**

Cliff **FEATURE TYPE:** 

**GEOMETRIC DIMENSIONS:** Length: 70 ft Height: 15 ft

LOCATION: Township: 9S Range: 40E Section: 6

**HANDHELD GPS POINTS:** Northing **Easting** 

**7092** 404738.60 2676383.94 **7093** 404742.66 2676396.73 **7094** 404680.29 2676385.84

SUBSTRATE: Sandstone/siltstone **EXPOSURE:** Southern facing slope

**DESCRIPTION OF FEATURE:** The cliff feature shown above has a hard sandstone/siltstone

face that overlooks a small draw. The solid rock face sits on top of soft sandy silt material that is highly erosive. Overhangs have

been created due to runoff flows.

# Township 9S, Range 40E SECTION 6

**Rock Outcrop Features** 



#### **Looking West**

**FEATURE TYPE: Rock Outcrop** 

**GEOMETRIC DIMENSIONS:** Length: 115 ft Height: 15 ft

LOCATION: Township: 9S Range: 40E Section: 6

**HANDHELD GPS POINTS:** Northing **Easting** 

**4007** 405259.72 2677261.10 **4008** 405241.43 2677147.99 **4009** 405250.07 2677189.05

SUBSTRATE: Sandstone/siltstone **EXPOSURE:** Southern facing slope

**DESCRIPTION OF FEATURE:** The rock outcrop shown above is composed

> sandstone/siltstone rocks, which are weathered and layered. Voids between and below the rocks are created as erosion

continues. This feature overlooks two channel bottoms.



Photo: 1\_11\_06\_33

#### **Looking Northeast**

**GEOMETRIC DIMENSIONS:** Length: 3890 ft Height: 20 ft

LOCATION: Township: 9S Range: 40E Section: 6

HANDHELD GPS POINTS:		Northing	Easting		Northing	Easting
	0005	400004 00	0075074 50	0074	400000 05	0077000

6065	403991.92	2675971.56	6074	403838.95	2677206.83
6066	404009.97	2675965.80	6075	403925.29	2677281.54
6067	404134.46	2675979.83	6076	404141.57	2677090.95
6068	404071.86	2676297.19	6077	404204.09	2677329.27
6069	403491.85	2676520.34	6078	404195.00	2677497.56
6070	403629.72	2676608.88	6079	404177.35	2677738.51
6071	403835.87	2676777.88	6080	404275.98	2677854.16
6072	403587.71	2676997.94	6081	404285.77	2678264.79
6073	403641.18	2677071.15	6082	404255.60	2678345.90

SUBSTRATE: Sandstone/siltstone

EXPOSURE: Northern facing slope

**DESCRIPTION OF FEATURE:** The rock outcrop shown above is a long rock layer, which has

been eroded, leaving a large number of rocks on the side of a hill in Section 6. The rocks vary in size and thickness, with some of the larger rocks having a thickness up to 10 feet. The pictures on the following pages show additional views of this feature.



Photo: 1\_11\_06\_34

**Looking East** 



Photo: 1\_11\_06\_3

**Looking East** 



Photo: 1 11 06 36

**Looking Southeast** 



Photo: 1\_11\_06\_37

**Looking Southeast** 



Photo: 1\_11\_06\_39

#### **Looking Southeast**

FEATURE TYPE: Rock Outcrop

**GEOMETRIC DIMENSIONS:** Area of outcrop: 0.13 acres

LOCATION: Township: 9S Range: 40E Section: 6

HANDHELD GPS POINTS: Northing Easting Northing Easting

**6083** 404652.83 2676996.68 **6086** 404479.70 2677056.62 **6084** 404638.07 2677103.13 **6087** 404436.48 2677073.54

**6085** 404607.99 2677075.68

SUBSTRATE: Sandstone/siltstone

EXPOSURE: Northern facing slope

**DESCRIPTION OF FEATURE:** The rock outcrop shown above is composed of layered,

sandstone/siltstone rocks. Voids between and below the rocks are created as erosion continues. The outcrop is located at the top of a small hill composed of sandy silt material. See the pictures on the following pages for additional views of this

feature.



Photo: 1\_11\_06\_40

**Looking East** 



Photo: 1\_11\_06\_41

**Looking Southeast** 

Revised 4/06; Reference – South Fork Extension Amendment #00174

313D-T9SR40E6-12



Photo: 1 11 06 42

**Looking South** 



Photo: 1\_11\_06\_43

**Looking East** 

Revised 4/06; Reference – South Fork Extension Amendment #00174

313D-T9SR40E6-13



Photo: 1\_11\_06\_44

#### **Looking South**

**FEATURE TYPE: Rock Outcrop** 

**GEOMETRIC DIMENSIONS:** Length: 120 ft Height: 10 ft

LOCATION: Township: 9S Range: 40E Section: 6

**HANDHELD GPS POINTS:** Northing **Easting** 

6088 404608.31 2676638.89 **6089** 404663.24 2676533.72

SUBSTRATE: Sandstone/siltstone **EXPOSURE:** Southern facing slope

**DESCRIPTION OF FEATURE:** The rock outcrop shown above is composed

sandstone/siltstone rocks. Voids between and below the rocks are created as erosion continues. The rock layer is exposed

within a soft sandy silt material.



Photo: 1 11 06 45

#### **Looking Northeast**

**FEATURE TYPE: Rock Outcrop** 

**GEOMETRIC DIMENSIONS:** Length: 100 ft Height: 20 ft

LOCATION: Township: 9S Range: 40E Section: 6

**HANDHELD GPS POINTS:** Northing **Easting** 

**6090** 404889.41 2676534.07 **6091** 404909.08 2676466.23 **6092** 404938.32 2676467.86


SUBSTRATE: Scoria

**EXPOSURE:** Southern facing slope

**DESCRIPTION OF FEATURE:** The rock outcrop feature shown above is located on a steep

(greater than 3H:1V) slope consisting of sandy silt material. Scoria caprocks like this feature are common in this area. The

face of the scoria caprock is fractured and jagged.



#### **Looking Northeast**

**FEATURE TYPE: Rock Outcrop** 

**GEOMETRIC DIMENSIONS:** Area of outcrop: 2.61 acres

LOCATION: Township: 9S Section: 6 Range: 40E

**HANDHELD GPS POINTS:** Northing **Easting Northing Easting** 

**7001** 401788.59 2677532.44 **7004** 402272.54 2678721.11 **7002** 401636.39 2678677.36 **7005** 402088.31 2678887.42 **7003** 401747.74 2678735.75 **7006** 2679014.90 401669.34

**SUBSTRATE:** Scoria

**EXPOSURE:** Southern facing slope

**DESCRIPTION OF FEATURE:** The scoria outcrop shown above contains scoria, which ranges

in size from small pieces to rocks six feet in diameter. Over the area of the feature, the scoria can be spaced as much as 100

feet apart from the next closest rock in the outcrop.



#### **Looking Southwest**

**FEATURE TYPE: Rock Outcrop** 

**GEOMETRIC DIMENSIONS:** Length: 60 ft Height: 10 ft

LOCATION: Township: 9S Range: 40E Section: 6

**HANDHELD GPS POINTS:** Northing **Easting Northing Easting** 

**7007** 401518.49 2679198.21 **7010** 401568.83 2679175.88 **7008** 401524.94 2679172.15 **7011** 401590.78 2679177.74

**7009** 401558.07 2679181.40

SUBSTRATE: Sandstone/siltstone **EXPOSURE:** Northern facing slope

**DESCRIPTION OF FEATURE:** The rock outcrop shown above is a rock layer that is located at


the bottom of riparian feature, R\_0024. The erosion caused by runoff flows has eroded the surrounding soil, leaving this outcrop. Beneath the rock layer the soil has also eroded, leaving a large overhang. The picture on the next page shows another

view of this feature.



Photo: 1\_12\_06\_04

**Looking West** 



#### **Looking Southeast**

**FEATURE TYPE: Rock Outcrop** 

**GEOMETRIC DIMENSIONS:** Length: 40 ft Height: 10 ft

LOCATION: Township: 9S Range: 40E Section: 6

**HANDHELD GPS POINTS:** Northing **Easting** 

**7012** 401820.17 2679498.49 **7013** 401856.86 2679505.04 **7014** 401835.17 2679510.92

SUBSTRATE: Sandstone/siltstone **EXPOSURE:** Northern facing slope

**DESCRIPTION OF FEATURE:** The rock outcrop shown above is a large, layered rock that

overlooks riparian feature, R\_0024. The feature sits at the top of

a sandy silt slope and has a weathered, jagged face.



#### **Looking North**

**FEATURE TYPE: Rock Outcrop** 

Height: 5 ft **GEOMETRIC DIMENSIONS:** Length: 105 ft

LOCATION: Township: 9S Range: 40E Section: 6

**HANDHELD GPS POINTS:** Northing **Easting** 

**7015** 401902.03 2679436.35 **7016** 402001.18 2679456.36

**SUBSTRATE:** Sandstone/siltstone **EXPOSURE:** Southern facing slope

DESCRIPTION OF FEATURE: This sandstone/siltstone rock outcrop occurs in the middle of a

soft, sandy silt slope. The rock layer has been exposed by runoff flows in riparian feature R\_0024 and is approximately five feet thick. Overhangs and crevices are frequent in this outcrop.



#### **Looking East**

**FEATURE TYPE: Rock Outcrop** 

**GEOMETRIC DIMENSIONS:** Length: 100 ft Height: 25 ft

LOCATION: Township: 9S Range: 40E Section: 6

**HANDHELD GPS POINTS:** Northing **Easting** Northing **Easting** 

2679659.14 **7017** 402081.43 2679567.45 **7019** 402044.31 **7018** 402051.26 2679648.58 **7020** 402045.50 2679584.14

Sand, silt, and sandstone/siltstone SUBSTRATE:

**EXPOSURE:** Southern facing slope

**DESCRIPTION OF FEATURE:** The rock outcrop shown above is located adjacent to RO\_0049.

The sandstone/siltstone rock layer is weathered and has a significant number of overhangs. Also included in this feature is the large, sandy silt cutbank directly beneath the rock layer.



#### **Looking East**

**FEATURE TYPE: Rock Outcrop** 

Area of Outcrop: 0.64 acres **GEOMETRIC DIMENSIONS:** 

LOCATION: Township: 9S Range: 40E Section: 6

**HANDHELD GPS POINTS:** Northing **Easting** Northing **Easting** 

**7022** 401302.23 2679499.99 **7024** 2679801.17 400947.33 **7023** 401272.23 2679586.28 **7025** 400922.93 2679724.42

SUBSTRATE: Scoria and sandstone/siltstone

**EXPOSURE:** Southern facing slope

**DESCRIPTION OF FEATURE:** The scoria outcrop shown above is located at the top of a hill

overlooking a small draw. The sizes of the scoria range from small to almost ten feet high. The pictures on the following page

for additional views of this outcrop.



Photo: 1\_12\_06\_11

**Looking South** 



Photo: 1\_12\_06\_1

**Looking East** 

Revised 4/06; Reference – South Fork Extension Amendment #00174

313D-T9SR40E6-23



#### **Looking Southeast**

**FEATURE TYPE: Rock Outcrop** 

**GEOMETRIC DIMENSIONS:** Area of outcrop: 0.19 acres

LOCATION: Township: 9S Range: 40E Section: 6

**HANDHELD GPS POINTS:** Northing **Easting** 

**7026** 400404.00 2678583.37 **7029** 400389.95 2678265.87

SUBSTRATE: Sandstone/siltstone **EXPOSURE:** Northern facing slope

**DESCRIPTION OF FEATURE:** The rock outcrop shown above is located at the very southern

portion of Section 6. The large sandstone/siltstone rocks are sometimes separated more than 50 feet from the nearest rock in the outcrop. The pictures on the next page show additional

views of this outcrop.



Photo: 1\_12\_06\_14

# **Looking Northwest**



Photo: 1\_12\_06\_15

**Looking West** 

Revised 4/06; Reference – South Fork Extension Amendment #00174



Photo: 1\_12\_06\_17

#### **Looking North**

**FEATURE TYPE:** Rock Outcrop

GEOMETRIC DIMENSIONS: Length: 15 ft Height: 10 ft

LOCATION: Township: 9S Range: 40E Section: 6

HANDHELD GPS POINTS: Northing Easting

**7033** 400417.76 2677220.61 **7034** 400440.04 2677232.80


SUBSTRATE: Sandstone/siltstone

EXPOSURE: Northern facing slope

**DESCRIPTION OF FEATURE:** The rock outcrop shown above sits on a small mound of sandy

silt soil. This feature is surrounded by a sparse population of

grass and sagebrush.



#### **Looking Northeast**

**FEATURE TYPE: Rock Outcrop** 

**GEOMETRIC DIMENSIONS:** Area of outcrop: 9.68 acres

LOCATION: Township: 9S Range: 40E Section: 6

**HANDHELD GPS POINTS:** Northing **Easting** 

**7035** 400597.53 2676917.45 **7038** 401001.35 2676214.05

SUBSTRATE: Sandstone/siltstone **EXPOSURE:** Northern facing slope

**DESCRIPTION OF FEATURE:** The rock outcrop shown above travels through the southern

boundary of Section 6. The sandstone/siltstone rocks are large and low-lying. The vegetation surrounding this feature is grass and sagebrush. See the pictures on the following page for more

views of this feature.



Photo: 1 12 06 19

# **Looking Northeast**



Photo: 1\_12\_06\_20

**Looking East** 



#### **Looking West**

**FEATURE TYPE: Rock Outcrop** 

**GEOMETRIC DIMENSIONS:** Area of outcrop: 2.47 acres

LOCATION: Township: 9S Range: 40E Section: 6

**HANDHELD GPS POINTS:** Northing Easting Northing Easting

**7039** 401972.63 2675461.14 **7042** 402592.89 2674905.84 **7040** 401958.66 2675368.54 **7043** 402616.77 2674967.10

**7041** 402473.92 2674837.35

SUBSTRATE: Scoria

**EXPOSURE:** Southern facing slope

DESCRIPTION OF FEATURE: Scoria rock outcrops, like the one shown above, are very

common in this area. This feature is located adjacent to the channel bank of a small draw. The sizes of the scoria rocks

range from small to several feet in diameter.



#### **Looking Southeast**

**FEATURE TYPE: Rock Outcrop** 

**GEOMETRIC DIMENSIONS:** Length: 100 ft Height: 15 ft

LOCATION: Township: 9S Range: 40E Section: 6

**HANDHELD GPS POINTS:** Northing **Easting** 

**7045** 401220.42 2674878.24 **7046** 401256.32 2674972.71 **7047** 401150.65 2674976.16

SUBSTRATE: Sandstone/siltstone **EXPOSURE:** Northern facing slope

**DESCRIPTION OF FEATURE:** The rock outcrop shown above consists of sandstone/siltstone

rocks at the top of a sandy silt hill. The feature is surrounded by grass, sagebrush and some small trees. Voids between and

below the rocks are frequent in this feature.



#### **Looking East**

**FEATURE TYPE: Rock Outcrop** 

**GEOMETRIC DIMENSIONS:** Area of outcrop: 0.18 acres

LOCATION: Township: 9S Range: 40E Section: 6

**HANDHELD GPS POINTS:** Northing Easting **Northing Easting** 

**7048** 401260.85 2675223.30 **7050** 401376.00 2675286.75 **7049** 401292.61 2675302.40 **7051** 401373.55 2675211.87

SUBSTRATE: Sandstone/siltstone **EXPOSURE:** Northern facing slope

**DESCRIPTION OF FEATURE:** The rock outcrop shown above is composed of weathered,

sandstone/siltstone rocks. Voids between and below the rocks are created as erosion continues. The vegetation surrounding

this feature consists of grass, sagebrush, and small trees.



#### **Looking Northeast**

**FEATURE TYPE: Rock Outcrop** 

Length: 270 ft **GEOMETRIC DIMENSIONS:** Height: 10 ft

LOCATION: Township: 9S Range: 40E Section: 6

**HANDHELD GPS POINTS: Northing Easting Northing Easting 7052** 402761.99 2674721.98 **7054** 

2674851.20 402762.55 **7053** 402815.95 2674810.68 **7055** 402914.22 2674916.04

SUBSTRATE: Sandstone/siltstone **EXPOSURE:** Southern facing slope

**DESCRIPTION OF FEATURE:** The rock outcrop shown above is located adjacent to R\_0028.

The total length of this feature is the summation of two separate sections. The feature consists of sandstone/siltstone rocks and has large voids beneath the rock layer due to erosion caused by

runoff flows.



#### **Looking Northeast**

**FEATURE TYPE: Rock Outcrop** 

**GEOMETRIC DIMENSIONS:** Area of outcrop: 0.11 acres

LOCATION: Township: 9S Range: 40E Section: 6

**HANDHELD GPS POINTS:** Northing Easting Northing **Easting** 

**7056** 402881.99 2675046.32 **7058** 402947.22 2675145.00 **7057** 402944.95 2675075.28 **7059** 402877.06 2675118.85

SUBSTRATE: Scoria

**EXPOSURE:** Southern facing slope

DESCRIPTION OF FEATURE: This small outcrop of scoria is located on the southern facing

bank of a small draw. The sizes of the scoria rocks range from small to several feet in diameter. This type of outcrop is very common in this area. See the picture on the next page for a

closer view of this feature.



**Looking North** 



Photo: 1\_12\_06\_29

#### **Looking North**

FEATURE TYPE: Rock Outcrop

**GEOMETRIC DIMENSIONS:** Length: 1810 ft Height: 10 ft

LOCATION: Township: 9S Range: 40E Section: 6

HANDHELD GPS POINTS: Northing Easting Northing Easting

**7060** 403088.23 2674770.79 **7063** 403635.07 2674760.70 **7061** 403306.19 2674743.00 **7064** 404123.82 2675765.65

**7062** 403556.81 2674597.84

SUBSTRATE: Sandstone/siltstone

EXPOSURE: Northern facing slope

**DESCRIPTION OF FEATURE:** The rock outcrop shown above is composed of

sandstone/siltstone rocks. Voids between and below the rocks are created as erosion continues. This outcrop is very similar to feature RO\_0042 in type and location. The two features were considered separately because there is a break between the two features at the east end of RO\_0060. See the picture on the

next page for another view of this feature.



Photo: 1 12 06 30

**Looking Southwest** 



Photo: 1 12 06 31

### **Looking West**

**FEATURE TYPE: Rock Outcrop** 

Length: 555 ft **GEOMETRIC DIMENSIONS:** Height: 20 ft

LOCATION: Township: 9S Range: 40E Section: 6

**HANDHELD GPS POINTS:** Northing Easting Northing **Easting** 

**7065** 404198.71 2675042.12 **7068** 404090.45 2674518.41 **7066** 404379.39 2674989.70 **7069** 403944.83 2674639.46

**7067** 404262.50 2674760.91

SUBSTRATE: Sandstone/siltstone, sand, and silt

**EXPOSURE:** Southern facing slope

DESCRIPTION OF FEATURE: The rock outcrop shown above is located at the top of a hill,

overlooking a small draw. Also included in this feature is the large, steep, sandy slope just below the rock outcrop. The

height and length include this slope.



Photo: 1\_12\_06\_34

### **Looking Northeast**

FEATURE TYPE:	Rock Outcrop

GEOMETRIC DIMENSIONS: Length: 1830 ft Height: 10 ft

LOCATION: Township: 9S Range: 40E Section: 6

HANDHELD GPS POINTS: Northing Easting Northing Easting

**7077** 405127.62 2674779.21 **7081** 404839.79 2675796.54 **7078** 404964.19 2675024.89 **7082** 405119.95 2675774.46 **7079** 405094.92 2675118.83 **7083** 404950.99 2676185.74

**7080** 405174.89 2675222.18

SUBSTRATE: Sandstone/siltstone

EXPOSURE: Southern facing slope

**DESCRIPTION OF FEATURE:** The rock outcrop shown above lies at the top of a sandy silt

slope. The feature travels a significant distance at a consistent elevation. Along its length, there are many areas of potential habitat. See the pictures on the following page for more views of

this feature.

Revised 4/06; Reference – South Fork Extension Amendment #00174



Photo: 1\_12\_06\_35

**Looking East** 



Photo: 1\_12\_06\_36

**Looking Southeast** 

Revised 4/06; Reference – South Fork Extension Amendment #00174



Photo: 1 12 06 37

### **Looking North**

**FEATURE TYPE: Rock Outcrop** 

**GEOMETRIC DIMENSIONS:** Length: 125 ft Height: 5 ft

LOCATION: Township: 9S Range: 40E Section: 6

**HANDHELD GPS POINTS:** Northing **Easting** 

**7084** 404818.67 2675931.62 **7085** 404745.43 2676034.81

**SUBSTRATE:** Sandstone/siltstone **EXPOSURE:** Southern facing slope

**DESCRIPTION OF FEATURE:** This rock outcrop consists of a grey, sandstone/siltstone rock

layer on sandy silt subsoil. The soil beneath the rock layer has eroded due to runoff flows. As shown by the above picture, this

feature also includes overhangs.



### **Looking East**

**FEATURE TYPE: Rock Outcrop** 

**GEOMETRIC DIMENSIONS:** Length: 135 ft Height: 5 ft

LOCATION: Township: 9S Range: 40E Section: 6

**HANDHELD GPS POINTS:** Northing **Easting** 

**7090** 404778.14 2675584.04 **7091** 404775.24 2675718.53

**SUBSTRATE:** Sandstone/siltstone **EXPOSURE:** Southern facing slope

**DESCRIPTION OF FEATURE:** This rock outcrop consists of a grey, sandstone/siltstone rock

layer on sandy silt subsoil. The soil beneath the rock layer has eroded due to runoff flows. As shown by the above picture, this

feature also includes areas of overhangs.



Photo: 1\_12\_06\_4

#### **Looking East**

FEATURE TYPE: Rock Outcrop

**GEOMETRIC DIMENSIONS:** Area of outcrop: 9.12 acres

LOCATION: Township: 9S Range: 40E Section: 6

HANDHELD GPS POINTS: Northing Easting Northing Easting

7095403021.002677404.207099402483.852678044.727096403398.932677583.097100402300.482677903.407097402952.052677972.517101402159.482677719.337098402735.782678051.977102402198.392677570.72

SUBSTRATE: Sandstone/siltstone

EXPOSURE: Not applicable

**DESCRIPTION OF FEATURE:** The large rock outcrop shown above consists of large,

sandstone/siltstone rocks at the top of a small hill. The rocks are rounded and sometimes reach a height of five to ten feet. The hill is vegetated with grass and sagebrush. See the pictures on

the following pages for additional views of this outcrop.

Revised 4/06; Reference – South Fork Extension Amendment #00174



Photo: 1 12 06 42

**Looking East** 



Photo: 1\_12\_06\_44

**Looking West** 

Revised 4/06; Reference – South Fork Extension Amendment #00174




Photo: 1 12 06 45

**Looking Northeast** 

# Township 9S, Range 40E SECTION 6

Riparian Areas

# RIPARIAN FEATURE: R\_0025



### **Looking Southwest**

**FEATURE TYPE:** Riparian Area

**GEOMETRIC DIMENSIONS:** See attached topographic map.

LOCATION: Township: 9S Range: 40E Section: 6

**HANDHELD GPS POINTS:** Northing **Easting** 

**7021** 401344.68 2679459.83

**SUBSTRATE:** Not applicable

**EXPOSURE:** Drainage runs in a northerly direction

**DESCRIPTION OF FEATURE:** This drainage has a wide bottom width, which is vegetated with

grass and sagebrush. The hills surrounding this drainage have

gentle to moderate slopes.

# RIPARIAN FEATURE: R\_0026



### **Looking North**

**FEATURE TYPE:** Riparian Area

See attached topographic map. **GEOMETRIC DIMENSIONS:** 

LOCATION: Township: 9S Range: 40E Section: 6

**HANDHELD GPS POINTS:** Northing **Easting** 

**7032** 400410.44 2677443.16

SUBSTRATE: Not applicable

Drainage runs in a northeasterly direction **EXPOSURE:** 

DESCRIPTION OF FEATURE: The drainage shown above has a wide bottom width, which is

vegetated with grass and sagebrush. The hills surrounding this

drainage have gentle to moderate slopes.

# RIPARIAN FEATURE: R\_0028



Photo: 1\_12\_06\_23

### **Looking North**

**FEATURE TYPE:** Riparian Area

**GEOMETRIC DIMENSIONS:** See attached topographic map

LOCATION: Township: 9S Range: 40E Section: 6

HANDHELD GPS POINTS: Northing Easting

**7044** 402399.70 2674798.42

**SUBSTRATE:** Not applicable

**EXPOSURE:** Drainage runs in a northerly direction

**DESCRIPTION OF FEATURE:** The drainage shown above has a varying bottom width, which is

vegetated with grass and sagebrush. The hills surrounding this range from gentle, vegetated slopes to steep sandy silt slopes.

Some slopes are vegetated with small trees.

# Township 9S, Range 40E SECTION 6

Other Features

# OTHER FEATURE: O\_0012



#### **Looking Northwest**

**FEATURE TYPE:** Cutbank

**GEOMETRIC DIMENSIONS:** Length: 85 ft Height: 15 ft

LOCATION: Township: 9S Range: 40E Section: 6

**HANDHELD GPS POINTS:** Northing **Easting** Northing **Easting** 

**7070** 403945.28 2674541.23 **7072** 2674588.18 403932.22 **7071** 403933.48 2674626.91 **7073** 403909.09 2674550.17

**SUBSTRATE:** Sandy silt

**EXPOSURE:** Southern facing slope

**DESCRIPTION OF FEATURE:** This large cut bank is located at the western border of Section 6.

The sandy silt slope has been created by the flows in the adjacent channel. The face of the feature is pocketed with holes.

### OTHER FEATURE: O\_0013



Photo: 1\_16\_06\_38

### **Looking Southwest**

**FEATURE TYPE:** Cutbank

**GEOMETRIC DIMENSIONS:** Length: 160 ft Height: 15 ft

LOCATION: Township: 9S Range: 40E Section: 6

**HANDHELD GPS POINTS:** Northing **Easting** Northing **Easting** 

**7086** 404455.58 2675759.98 **7088** 404490.53 2675601.19 **7087** 404478.06 2675666.21 **7089** 404424.85 2675600.75

**SUBSTRATE:** Sandy silt

Northern facing slope **EXPOSURE:** 

**DESCRIPTION OF FEATURE:** The cutbank shown above was caused by runoff flows through

the adjacent channel bottom. The sandy silt bank has holes for

habitat for birds and other animals.