Township 8S, Range 39E SECTION 36

Township 8S, Range 39E SECTION 36

Cliff Features




Photo: 1_5_06_07

Looking North

FEATURE TYPE: Cliff

GEOMETRIC DIMENSIONS: Length: 65 ft Height: 30 ft

LOCATION: Township: 8S Range: 39E Section: 36

HANDHELD GPS POINTS: Northing Easting Northing Easting

3007 409058.71 2670361.67 **3009** 409051.92 2670377.39 **3008** 409041.74 2670400.98 **3010** 409061.68 2670340.90

SUBSTRATE: Sandstone/siltstone

EXPOSURE: Southern facing slope

DESCRIPTION OF FEATURE: The cliff feature shown above has a hard sandstone/siltstone

face that is exposed near the middle of a sandy silt slope. The solid rock face of the feature has pockets and crevices due to

weathering and erosion.



Photo: 1_5_06_08

Looking North

Cliff **FEATURE TYPE:**

GEOMETRIC DIMENSIONS: Length: 50 ft Height: 40 ft

LOCATION: Township: 8S Range: 39E Section: 36

HANDHELD GPS POINTS: Northing Easting **Northing** Easting

3011 408935.28 2670267.48 **3013** 408958.78 2670204.71 **3012** 408981.98 2670245.30 **3014** 408922.09 2670198.14

SUBSTRATE: Sandy silt

Southern facing slope **EXPOSURE:**

DESCRIPTION OF FEATURE: The cliff feature shown above is composed of sandy silt soil, with

a sandstone/siltstone rock layer at the top. The soil is highly

erosive and overlooks a small draw.



Photo: 1 5 06 09

Looking North

FEATURE TYPE: Cliff

GEOMETRIC DIMENSIONS: Length: 130 ft Height: 20 ft

LOCATION: Township: 8S Range: 39E Section: 36

HANDHELD GPS POINTS: Northing Easting

3015 409219.89 2670157.49 **3016** 409137.72 2670098.14

SUBSTRATE: Sandstone/siltstone

EXPOSURE: Southern facing slope

DESCRIPTION OF FEATURE: This overhang has been exposed due to the erosion of the sandy

silt soil around and below the hard sandstone/siltstone rock layer. Large, flat rocks have been deposited below the feature

as a result of the rock layer breaking away.



Photo: 1 5 06 28

Looking South

FEATURE TYPE: Cliff

GEOMETRIC DIMENSIONS: Length: 25 ft Height: 30 ft

LOCATION: Township: 8S Range: 39E Section: 36

HANDHELD GPS POINTS: Northing Easting

3029 407918.46 2669731.95 **3030** 407935.13 2669796.01 **3031** 407894.46 2669779.24

SUBSTRATE: Sandstone/siltstone

EXPOSURE: Northern facing slope

DESCRIPTION OF FEATURE: The cliff feature shown above has a hard sandstone/siltstone

face that rests at the top of a sandy silt slope. The feature is located adjacent to the Pearson Creek channel bottom. The face of the cliff is weathered and eroded, leaving pockets and

voids.



Photo: 1 9 06 30

Looking Northeast

FEATURE TYPE: Cliff

GEOMETRIC DIMENSIONS: Length: 90 ft Height: 15 ft

LOCATION: Township: 8S Range: 39E Section: 36

HANDHELD GPS POINTS: Northing **Easting Northing Easting**

4062 406675.57 2672800.88 4066 406760.89 2672844.62 4063 406660.66 2672791.03 4067 406856.98 2672882.84 406712.18 4064 2672804.86 **4068** 406850.19 2672898.57

4065 406716.66 2672830.55

SUBSTRATE: Sandstone/siltstone **EXPOSURE:** Northern facing slope

DESCRIPTION OF FEATURE: The cliff feature shown above has a hard sandstone/siltstone

face that rests at the top of a sandy silt slope. The solid rock face of the feature has pockets and crevices due to weathering and erosion. The sandy silt soil beneath the rocks has also eroded creating voids and overhangs. See the pictures on the

next page for additional views of this feature.



Photo: 1 9 06 31

Looking East



Photo: 1_9_06_32

Looking North



Photo: 1_10_06_01

Looking Northwest

FEATURE TYPE: Cliff

GEOMETRIC DIMENSIONS: Length: 130 ft Height: 10 ft

LOCATION: Township: 8S Range: 39E Section: 36

HANDHELD GPS POINTS: Northing **Easting Northing Easting**

5001 407406.42 2672952.83 **5003** 407514.06 2672897.64 **5002** 407407.01 2672970.89 **5004** 407498.81 2672877.46

SUBSTRATE: Sandstone/siltstone **EXPOSURE:** Southern facing slope

DESCRIPTION OF FEATURE: The cliff feature shown above has a hard sandstone/siltstone

face that rests at the top of a sandy silt slope. It is located adjacent to the Pearson Creek channel bottom. The soil beneath the rock layer has eroded, leaving overhangs. See the pictures on the next page for additional views of this feature.



Looking Northwest



Looking West



Photo: 1_10_06_04

Looking North

FEATURE TYPE: Cliff

GEOMETRIC DIMENSIONS: Length: 45 ft Height: 10 ft

LOCATION: Township: 8S Range: 39E Section: 36

HANDHELD GPS POINTS: Northing Easting Northing Easting

5005 407429.84
 2673112.28
 5008 407494.09
 2673068.84

 5006 407451.29
 2673098.66
 5009 407462.64
 2673111.21

 5007 407476.12
 2673077.18
 5010 407426.87
 2673133.05

SUBSTRATE: Sandstone/siltstone

EXPOSURE: Southern facing slope

DESCRIPTION OF FEATURE: The cliff feature shown above has a hard sandstone/siltstone

face that rests at the top of a sandy silt slope. Features like the one shown above are very common in this area. The soil beneath the rock layer has eroded, leaving overhangs. See the pictures on the next page for additional views of this feature.



Photo: 1_10_06_05

Looking Northwest



Photo: 1_10_06_06

Looking North



Looking Northeast

FEATURE TYPE: Cliff

GEOMETRIC DIMENSIONS: Length: 570 ft Height: 25 ft

LOCATION: Township: 8S Range: 39E Section: 36

HANDHELD GPS POINTS: Northing Easting **Northing Easting**

5071 405548.97 2669441.71 **5073** 405342.57 2669714.58 **5072** 405377.06 2669540.31 **5074** 405424.94 2669892.82

SUBSTRATE: Sandstone/siltstone **EXPOSURE:** Southern facing slope

DESCRIPTION OF FEATURE: The cliff feature shown above has a hard sandstone/siltstone

face that rests at the top of a sandy silt slope. The solid rock face of the feature has pockets and crevices due to weathering and erosion. This feature consists of three cliff features that are separated by less than 50 feet. See the pictures on the following

pages for additional views of this feature.

Section 17.24.313 Addendum D

CLIFF FEATURE: C_0017



Photo: 1_10_06_47

Looking Northeast



Photo: 1_10_06_48

Looking Northeast




Photo: 1 10 06 49

Looking North



Photo: 1_10_06_50

Looking East



Photo: 1_11_06_25

Looking Southwest

FEATURE TYPE: Cliff

GEOMETRIC DIMENSIONS: Length: 25 ft Height: 30 ft

LOCATION: Township: 8S Range: 39E Section: 36

HANDHELD GPS POINTS: Northing Easting

6051407844.442670938.516052407850.982670915.046053407806.922670906.14

SUBSTRATE: Sandstone/siltstone

EXPOSURE: Northern facing slope

DESCRIPTION OF FEATURE: The cliff feature shown above has a hard sandstone/siltstone

face that rests at the top of a sandy silt slope. The solid rock face of the feature has pockets and crevices due to weathering and erosion. The slope below the feature is vegetated with

grass and sagebrush.



Photo: 1_17_06_04

Looking North

FEATURE TYPE: Cliff

GEOMETRIC DIMENSIONS: Length: 90 ft Height: 10 ft

LOCATION: Township: 8S Range: 39E Section: 36

HANDHELD GPS POINTS: Northing Easting

9012410113.642672296.309013410166.082672338.529014410127.502672386.28

SUBSTRATE: Sandstone/siltstone

EXPOSURE: Southern facing slope

DESCRIPTION OF FEATURE: The cliff feature shown above has a hard sandstone/siltstone

face that rests at the top of a sandy silt slope. Due to the weathering of the subsoil, overhangs have been created below the rock layer. See the picture on the following page for another

view of this feature.



Photo: 1_17_06_05

Looking West



Photo: 1_17_06_09

Looking North

Cliff **FEATURE TYPE:**

GEOMETRIC DIMENSIONS: Length: 195 ft Height: 20 ft

LOCATION: Township: 8S Range: 39E Section: 36

HANDHELD GPS POINTS: Northing **Easting**

9022 410464.04 2673873.91 9023 410539.81 2673848.19 **9024** 410650.22 2673878.18

SUBSTRATE: Sandstone/siltstone **EXPOSURE:** Northern facing slope

DESCRIPTION OF FEATURE: The cliff feature shown above is composed

sandstone/siltstone that rests at the top of a sandy silt slope. The face has pockets and crevices due to erosion. See the

picture on the next page for another view of this feature.



Photo: 1_17_06_10

Looking East



Photo: 1_17_06_27

Looking East

FEATURE TYPE: Cliff

GEOMETRIC DIMENSIONS: Length: 240 ft Height: 10 ft

LOCATION: Township: 8S Range: 39E Section: 36

HANDHELD GPS POINTS: Northing Easting Northing Easting

9057 410511.58 2671407.48 **9059** 410431.42 2671410.09 **9058** 410475.39 2671416.41 **9060** 410325.53 2671294.67

SUBSTRATE: Sandstone/siltstone

EXPOSURE: Southern facing slope

DESCRIPTION OF FEATURE: The small cliff feature shown above is composed of layered

sandstone/siltstone that sits on a slope vegetated with grass and sagebrush. The solid rock face of the feature has pockets and

crevices due to weathering and erosion.

Section 17.24.313 Addendum D

CLIFF FEATURE: C_0036



Photo: 1_17_06_33

Looking West

FEATURE TYPE: Cliff

GEOMETRIC DIMENSIONS: Length: 30 ft Height: 10 ft

LOCATION: Township: 8S Range: 39E Section: 36

HANDHELD GPS POINTS: Northing Easting

9067 410427.25 2670831.47 **9068** 410456.40 2670830.52

SUBSTRATE: Siltstone

EXPOSURE: Northern facing slope

DESCRIPTION OF FEATURE: The cliff feature shown above is a siltstone rock layer that has

been exposed by the erosion of the sandy silt soil surrounding the feature. An overhang has been created below the rock layer,

which is located adjacent to a small channel.

Township 8S, Range 39E SECTION 36

Rock Outcrop Features



Looking Northwest

FEATURE TYPE: Rock Outcrop

GEOMETRIC DIMENSIONS: Length: 410 ft Height: 10 ft

LOCATION: Township: 8S Range: 39E Section: 36

HANDHELD GPS POINTS: Northing **Easting**

2023 407181.17 2674438.29 **2024** 407091.78 2674381.77 **2025** 407107.54 2674081.49

SUBSTRATE: Sandstone/siltstone **EXPOSURE:** Southern facing slope

DESCRIPTION OF FEATURE: The rock outcrop shown above is composed

> sandstone/siltstone rocks, which are weathered and stacked. The feature sits on sandy silt soil, which is highly erosive. As the sand beneath the rock layer is eroded, overhangs and more outcrops are created. See the picture on the next page for a

closer view of this feature.



Photo: 1 4 06 11

Looking West



Looking North

FEATURE TYPE: Rock Outcrop

GEOMETRIC DIMENSIONS: Area of outcrop: 0.18 acres

LOCATION: Township: 8S Range: 39E Section: 36

HANDHELD GPS POINTS: Northing **Easting Northing Easting**

2026 407002.77 2673888.51 **2029** 2673896.46 407075.98 **2027** 407055.32 2673822.19 **2030** 407069.95 2673935.42

2028 407122.26 2673861.36

SUBSTRATE: Sandstone

EXPOSURE: Southern facing slope

DESCRIPTION OF FEATURE: The rock outcrop shown above is located on the top of a small

mound of soft sandy silt. The flat, rectangular rocks are stacked, which leaves voids between and below the outcrop. Holes in the

soil beneath the rocks are frequent in this feature.



Looking Northwest

FEATURE TYPE: Rock Outcrop

Length: 45 ft Height: 10 ft **GEOMETRIC DIMENSIONS:**

LOCATION: Township: 8S Range: 39E Section: 36

HANDHELD GPS POINTS: Northing **Easting** Northing **Easting**

2031 407126.05 2673641.58 **2034** 407158.29 2673511.32 **2032** 407126.25 2673535.62 **2035** 407181.08 2673539.01

2033 407184.89 2673544.05

SUBSTRATE: Sandstone/siltstone **EXPOSURE:** Southern facing slope

DESCRIPTION OF FEATURE: The rock outcrop shown above is composed

> sandstone/siltstone rocks, which are weathered and stacked. The feature sits on sandy silt soil, which is highly erosive. As the sand beneath the rock layer is eroded, overhangs and more outcrops are created. This feature also includes a very small

cliff-like feature at the top of the slope.



Looking North

FEATURE TYPE: Rock Outcrop

GEOMETRIC DIMENSIONS: Length: 300 ft Height: 15 ft

LOCATION: Township: 8S Range: 39E Section: 36

HANDHELD GPS POINTS: Northing **Easting**

2036 407375.55 2673574.02 **2037** 407640.83 2673431.01

SUBSTRATE: Sandstone/siltstone **EXPOSURE:** Southern facing slope

DESCRIPTION OF FEATURE: The rock outcrop shown above is located at the top of a small

hill. The sandstone/siltstone rocks are large and are aligned in a long, narrow pattern. Voids between and below the rocks are

frequent in this feature.



Photo: 1_4_06_15

Looking North

FEATURE TYPE: Rock Outcrop

GEOMETRIC DIMENSIONS: Length: 230 ft Height: 5 ft

LOCATION: Township: 8S Range: 39E Section: 36

HANDHELD GPS POINTS: Northing Easting

2038 407558.97 2673157.17 **2039** 407608.48 2673109.05 **2040** 407706.57 2672984.40

SUBSTRATE: Siltstone

EXPOSURE: Southern facing slope

DESCRIPTION OF FEATURE: The rock outcrop shown above is composed of

sandstone/siltstone rocks, which are weathered and layered. The feature sits on sandy silt soil, which is highly erosive. The surrounding slope is vegetated with grass, sagebrush, and some

small trees.



Looking East

FEATURE TYPE: Rock Outcrop

GEOMETRIC DIMENSIONS: Length: 75 ft Height: 5 ft

LOCATION: Township: 8S Range: 39E Section: 36

HANDHELD GPS POINTS: Northing **Easting**

2041 408233.45 2672584.82 **2042** 408161.08 2672602.68

SUBSTRATE: Sandstone

EXPOSURE: Southern facing slope

DESCRIPTION OF FEATURE: The rock outcrop shown above is composed of

sandstone/siltstone rocks, which are weathered and layered. Voids between and below the rocks are created as erosion

continues.



Photo: 1_4_06_17

Looking East

FEATURE TYPE: Rock Outcrop

GEOMETRIC DIMENSIONS: Length: 80 ft Height: 5 ft

LOCATION: Township: 8S Range: 39E Section: 36

HANDHELD GPS POINTS: Northing Easting

2043 408537.53 2672512.92 **2044** 408465.41 2672538.52

SUBSTRATE: Sandstone

EXPOSURE: Southern facing slope

DESCRIPTION OF FEATURE: The rock outcrop shown above is composed or

sandstone/siltstone rocks, which are weathered and layered. The feature sits on sandy silt soil, which is highly erosive. The surrounding slope is vegetated with grass, sagebrush, and some

small trees.



Looking Northwest

FEATURE TYPE: Rock Outcrop

GEOMETRIC DIMENSIONS: Length: 210 ft Height: 5 ft

LOCATION: Township: 8S Range: 39E Section: 36

HANDHELD GPS POINTS: Northing Easting **Northing Easting**

2045 408406.97 2671749.72 **2047** 2671732.08 408552.31 **2046** 408490.61 2671741.84 **2048** 408579.66 2671788.04

SUBSTRATE: Sandstone

EXPOSURE: Southern facing slope

DESCRIPTION OF FEATURE: The rock outcrop shown above is located on a moderately

sloped hill. The sandstone/siltstone rocks are aligned in a long, narrow pattern. This feature is located in an area that is

vegetated with grass and sagebrush.



Photo: 1_4_06_19

Looking Northwest

FEATURE TYPE: Rock Outcrop

GEOMETRIC DIMENSIONS: Area of outcrop: 0.52 acres

LOCATION: Township: 8S Range: 39E Section: 36

HANDHELD GPS POINTS: Northing Easting Northing Easting

2049409034.782671424.432053409122.202671307.902050408998.222671309.342054409195.582671321.022051409051.202671255.942055409118.092671406.22

2052 409105.36 2671238.68

SUBSTRATE: Sandstone/siltstone

EXPOSURE: Not applicable

DESCRIPTION OF FEATURE: The rock outcrop shown above is located on a pointed hill. The

rocks are composed of sandstone/siltstone and lie over a 360 degree pattern around the point of this hill. The subsoil is sandy

silt and is highly erosive.



Looking Northwest

FEATURE TYPE: Rock Outcrop

GEOMETRIC DIMENSIONS: Area of outcrop: 2.68 acres

LOCATION: Township: 8S Section: 36 Range: 39E

HANDHELD GPS POINTS: Northing **Easting Northing Easting**

3001 408835.17 2671118.25 **3004** 408939.41 2670507.65 **3002** 408958.65 2671101.33 **3005** 409181.92 2670561.80 **3003** 408866.34 2670954.46 **3006** 2670754.46 409137.09

SUBSTRATE: Silt, sand, and sandstone/siltstone

EXPOSURE: Southern facing slope

DESCRIPTION OF FEATURE: The large outcrop shown above is located on a steep (greater

than 3H:1V), sandy silt slope. The rocks in this outcrop are large, rectangular and create many areas of protection. The rocks appear to be deposited on the slope due to the erosion of a thick rock layer towards the top of the hill. See the pictures on

the following pages for additional views of this feature.



Photo: 1 5 06 02

Looking Northeast



Photo: 1_5_06_03

Looking North

Revised 4/06; Reference – South Fork Extension Amendment #00174

313D-T8SR39E36-34



Photo: 1_5_06_04

Looking South




Photo: 1_5_06_05

Looking East

Revised 4/06; Reference – South Fork Extension Amendment #00174

313D-T8SR39E36-35



Looking East

FEATURE TYPE: Rock Outcrop

GEOMETRIC DIMENSIONS: Area of outcrop: 0.03 acres

LOCATION: Township: 8S Range: 39E Section: 36

HANDHELD GPS POINTS: Northing Easting Northing **Easting**

3032 408000.69 2671819.77 **3035** 408067.37 2671851.19 **3033** 408025.95 2671811.19 **3036** 408030.26 2671831.73

3034 408085.09 2671835.11

SUBSTRATE: Sandstone/siltstone **EXPOSURE:** Southern facing slope

DESCRIPTION OF FEATURE: The rock outcrop shown above is composed

> sandstone/siltstone rocks, which are weathered and stacked. Voids between and below the rocks are created as erosion

continues. The feature sits on soft, sandy silt soil.



Looking Northeast

FEATURE TYPE: Rock Outcrop

GEOMETRIC DIMENSIONS: Length: 305 ft Width: 20 ft

LOCATION: Township: 8S Range: 39E Section: 36

HANDHELD GPS POINTS: Northing **Easting Northing Easting**

2674057.29 **4030** 2673960.53 4027 406581.47 406457.94 **4028** 406610.82 2673950.38 **4031** 406457.02 2673932.14

4029 406566.25 2673925.99

SUBSTRATE: Sandstone/siltstone **EXPOSURE:** Northern facing slope

DESCRIPTION OF FEATURE: Rock outcrops like the one shown above are common in the

Pearson Creek drainage area. This rock outcrop is located at the top of a small draw, and erosion from runoff flows has cut the rock and the subsoil. Overhangs are frequent in this feature.



Looking Northeast

FEATURE TYPE: Rock Outcrop

GEOMETRIC DIMENSIONS: Length: 110 ft Height: 5 ft

LOCATION: Township: 8S Range: 39E Section: 36

HANDHELD GPS POINTS: Northing **Easting Northing Easting**

4032 406310.35 2673572.53 **4034** 406423.65 2673579.18 **4033** 406370.33 2673622.26 **4035** 406437.21 2673547.73

SUBSTRATE: Sandstone

EXPOSURE: Northern facing slope

DESCRIPTION OF FEATURE: The rock outcrop shown above sits at the top of a small hill. The

rock is layered sandstone, which has frequent holes and voids along its length. See the picture on the following page for

another view of this feature.



Photo: 1 9 06 19

Looking North



Looking North

FEATURE TYPE: Rock Outcrop

GEOMETRIC DIMENSIONS: Length: 35 ft Height: 10 ft

LOCATION: Township: 8S Range: 39E Section: 36

HANDHELD GPS POINTS: Northing **Easting**

4036 406607.22 2672942.65 **4037** 406574.51 2672946.30 **4038** 406588.84 2672938.08

SUBSTRATE: Sandstone

EXPOSURE: Northern facing slope

DESCRIPTION OF FEATURE: The rock outcrop shown above is composed

> sandstone/siltstone rocks, which are weathered and layered. Small rocks have been deposited along the sandy silt slope below the feature. The vegetation around this feature is grass,

sagebrush, and some small trees.



Photo: 1_9_06_21

Looking Northeast

FEATURE TYPE: Rock Outcrop

GEOMETRIC DIMENSIONS: Area of outcrop: 0.32 acres

LOCATION: Township: 8S Range: 39E Section: 36

HANDHELD GPS POINTS: Northing Easting Northing Easting

4039405949.832672581.574043405972.502672717.804040405878.632672635.574044405944.732672648.924041405843.872672688.384045405880.812672702.69

4042 405864.61 2672765.24

SUBSTRATE: Sandstone/siltstone

EXPOSURE: Northern facing slope

DESCRIPTION OF FEATURE: The rock outcrop shown above is composed of

sandstone/siltstone rocks, which have been exposed due to erosion of the sandy silt slope below the rock layer. Rocks have been deposited on the slope below the feature, creating

additional habitat.



Looking East

FEATURE TYPE: Rock Outcrop

GEOMETRIC DIMENSIONS: Area of outcrop: 0.01 acres

LOCATION: Township: 8S Range: 39E Section: 36

HANDHELD GPS POINTS: Northing Easting Northing **Easting**

> **4046** 405788.91 2672343.87 **4049** 405815.42 2672374.02 **4047** 405786.27 2672374.97 **4050** 405789.58 2672364.53

4048 405786.52 2672382.71

SUBSTRATE: Scoria

EXPOSURE: Southern facing slope

DESCRIPTION OF FEATURE: Scoria outcrops like the one shown above are common in this

area. This feature is composed of scoria that varies in size from small to a several feet in diameter. The feature is located in an area that is relatively flat and is vegetated with grass and

sagebrush.



Photo: 1_9_06_23

Looking North

FEATURE TYPE: Rock Outcrop

GEOMETRIC DIMENSIONS: Length: 25 ft Height: 10 ft

LOCATION: Township: 8S Range: 39E Section: 36

HANDHELD GPS POINTS: Northing Easting

4051 405769.52 2672308.32 **4052** 405761.98 2672300.81 **4053** 405754.52 2672295.89

SUBSTRATE: Scoria

EXPOSURE: Southern facing slope

DESCRIPTION OF FEATURE: Scoria outcrops like the one shown above are common in this

area. This feature is composed of scoria that varies in size from small to a several feet in diameter. The feature is located in an area that is relatively flat and is vegetated with grass and

sagebrush.



Photo: 1 9 06 24

Looking West

FEATURE TYPE: Rock Outcrop

GEOMETRIC DIMENSIONS: Area of outcrop: 1.15 acres

LOCATION: Township: 8S Section: 36 Range: 39E

HANDHELD GPS POINTS: Northing **Easting Northing Easting**

4054 405755.32 2672207.99 **4058** 405661.99 2671805.29 **4055** 405764.32 2672148.26 **4059** 405644.28 2671821.37 **4056** 405742.83 2672048.17 **4060** 405598.04 2671970.18 **4057** 405743.63 2671735.44 **4061** 405590.79 2672084.13

SUBSTRATE: Scoria

EXPOSURE: Southern facing slope

DESCRIPTION OF FEATURE: Scoria outcrops like the one shown above are common in this

area. This feature is composed of scoria that varies in size from small to a several feet in diameter. The feature is located along the top of a small slope, which is vegetated with grass and sagebrush. See the pictures on the following pages for

additional views of this feature.




Photo: 1_9_06_25

Looking South



Photo: 1_9_06_26

Looking Southeast

Revised 4/06; Reference – South Fork Extension Amendment #00174

313D-T8SR39E36-45



Photo: 1 9 06 27

Looking North



Photo: 1_9_06_28

Looking Northwest



Photo: 1_10_06_07

Looking Southwest

FEATURE TYPE: Rock Outcrop

GEOMETRIC DIMENSIONS: Area of outcrop: 0.10 acres

LOCATION: Township: 8S Range: 39E Section: 36

HANDHELD GPS POINTS: Northing Easting Northing Easting 5011 406515.37 2670898.94 **5013** 406444.96 2670865.0

5011 406515.37 2670898.94 **5013** 406444.96 2670865.04 **5012** 406571.83 2670840.25 **5014** 406442.49 2670901.30

SUBSTRATE: Sandstone/siltstone

EXPOSURE: Northern facing slope

DESCRIPTION OF FEATURE: The rock outcrop shown above is composed of

sandstone/siltstone rocks, which are weathered and low-lying. The feature is located on a slope that is vegetated with grass

and sagebrush.



Photo: 1_10_06_10

Looking West

FEATURE TYPE: Rock Outcrop

GEOMETRIC DIMENSIONS: Length: 100 ft Height: 10 ft

LOCATION: Township: 8S Range: 39E Section: 36

HANDHELD GPS POINTS: Northing Easting Northing Easting

5015 406732.20
 2670385.40
 5017 406792.39
 2670329.18

 5016 406779.48
 2670381.29
 5018 406742.79
 2670374.72

SUBSTRATE: Sand, silt, and sandstone/siltstone

EXPOSURE: Northern facing slope

DESCRIPTION OF FEATURE: The rock outcrop shown above is composed of

sandstone/siltstone rocks, which are weathered and layered. Voids between and below the rocks are created as erosion

continues.




Photo: 1_10_06_11

Looking Southwest

FEATURE TYPE: Rock Outcrop

GEOMETRIC DIMENSIONS: Area of outcrop: 6.97 acres

LOCATION: Township: 8S Range: 39E Section: 36

HANDHELD GPS POINTS: Northing Easting Northing Easting

5019 406645.14
 2670062.62
 5022 406346.80
 2669635.55

 5020 406605.85
 2670200.85
 5023¹ 406646.13
 2669078.01

 5021 406373.37
 2669893.11
 5024¹ 406852.37
 2669138.53

 ¹
 This point is located in Township 8S,Range 39E, Section 35.

SUBSTRATE: Sandstone/siltstone

EXPOSURE: Northern facing slope

DESCRIPTION OF FEATURE: The rock outcrop shown above is composed of

sandstone/siltstone rocks, which lie at the top of a northern facing slope. The rock layer is approximately 10 to 15 feet thick. Many rocks have been deposited on the slope due to erosion. See the pictures on the following pages for additional views of

this feature.



Photo: 1 10 06 12

Looking South



Photo: 1_10_06_13

Looking South

Revised 4/06; Reference – South Fork Extension Amendment #00174

313D-T8SR39E36-50



Photo: 1_10_06_14

Looking Northwest



Photo: 1_10_06_15

Looking Southeast

Revised 4/06; Reference – South Fork Extension Amendment #00174

313D-T8SR39E36-51



Photo: 1_10_06_16

Looking Northwest



Photo: 1_10_06_51

Looking East

FEATURE TYPE: Rock Outcrop

GEOMETRIC DIMENSIONS: Area of outcrop: 8.39 acres

LOCATION: Township: 8S Range: 39E Section: 36

HANDHELD GPS POINTS: Northing Easting Northing Easting

5075 405572.81
 2669727.80
 5077 405757.66
 2670592.72

 5076 405517.22
 2670264.56
 5078 406471.19
 2670773.74

SUBSTRATE: Sandstone/siltstone

EXPOSURE: Southern facing slope

DESCRIPTION OF FEATURE: The rock outcrop shown above is composed of

sandstone/siltstone rocks, which lie at the top of a southern facing slope. The rock layer is approximately 10 to 15 feet thick. Many rocks have been deposited on the slope due to erosion. See the pictures on the following pages for additional views of

this feature.



Photo: 1_10_06_52

Looking East



Photo: 1_10_06_53

Looking Northeast



Photo: 1_11_06_26

Looking North

FEATURE TYPE: Rock Outcrop

GEOMETRIC DIMENSIONS: Length: 65 ft Height: 10 ft

LOCATION: Township: 8S Range: 39E Section: 36

HANDHELD GPS POINTS: Northing Easting

6054 407738.63 2671275.29 **6055** 407692.68 2671320.71

SUBSTRATE: Sandstone/siltstone

EXPOSURE: Northern facing slope

DESCRIPTION OF FEATURE: This rock outcrop is composed of a sandstone/siltstone rock

layer that has been exposed due to erosion caused by runoff flows. This feature is located adjacent to the Pearson Creek

channel bottom.



Photo: 1_16_06_27

Looking East

FEATURE TYPE: Rock Outcrop

GEOMETRIC DIMENSIONS: Area of outcrop: 0.44 acres

LOCATION: Township: 8S Range: 39E Section: 36

HANDHELD GPS POINTS: Northing Easting

8069409690.032673516.738070409765.262673586.628071409454.962673803.44

SUBSTRATE: Sandstone/siltstone

EXPOSURE: Not applicable

DESCRIPTION OF FEATURE: The rock outcrop shown above is composed of layered,

sandstone/siltstone rocks, which are weathered. The feature sits on sandy silt soil, which is highly erosive. The surrounding slope

is vegetated with grass and sagebrush.



Looking East

FEATURE TYPE: Rock Outcrop

GEOMETRIC DIMENSIONS: Area of outcrop: 0.17 acres

LOCATION: Township: 8S Range: 39E Section: 36

HANDHELD GPS POINTS: Northing Easting **Northing Easting**

8073 409730.75 2672861.69 **8075** 409607.27 2672878.63 **8074** 409618.91 2672787.81 **8076** 409680.91 2672899.49

SUBSTRATE: Sandstone/siltstone **EXPOSURE:** Northern facing slope

DESCRIPTION OF FEATURE: The rock outcrop shown above is composed

sandstone/siltstone rocks. The feature sits on sandy silt soil, which is highly erosive. The surrounding slope is vegetated with grass, sagebrush, and some small trees. See the pictures on

the next page for additional views of this feature.



Photo: 1_16_06_30

Looking Southwest



Photo: 1_16_06_31

Looking North



Looking East

FEATURE TYPE: Rock Outcrop

GEOMETRIC DIMENSIONS: Length: 110 ft Height: 10 ft

LOCATION: Township: 8S Range: 39E Section: 36

HANDHELD GPS POINTS: Northing Easting **Northing Easting 8077** 409473.21 2673131.04 **8079** 2673138.34 409407.79

8078 409447.62 2673129.29 **8080** 409376.51 2673185.87

SUBSTRATE: Sandstone/siltstone **EXPOSURE:** Northern facing slope

DESCRIPTION OF FEATURE: The rock outcrop shown above is composed of weathered

sandstone/siltstone rocks. The layout of the feature is long and narrow and travels in a curved shape along the top of the draw. See the picture on the next page for another view of this feature.



Photo: 1_16_06_33

Looking South



Photo: 1_16_06_34

Looking North

FEATURE TYPE: Rock Outcrop

GEOMETRIC DIMENSIONS: Area of outcrop: 0.08 acres

LOCATION: Township: 8S Range: 39E Section: 36

HANDHELD GPS POINTS: Northing Easting

8081409407.762673249.448082409434.772673295.078083409588.162673300.42

SUBSTRATE: Sandstone/siltstone
EXPOSURE: Northern facing slope

DESCRIPTION OF FEATURE: The rock outcrop shown above consists of flat

sandstone/siltstone rocks, which sit on soft, sandy silt soil. The rocks are layered and low-lying. This feature is located on a northern facing slope that is vegetated with sparse grass,

sagebrush, and small trees.



Looking Northwest

FEATURE TYPE: Rock Outcrop

GEOMETRIC DIMENSIONS: Length: 50 ft Height: 5 ft

LOCATION: Township: 8S Range: 39E Section: 36

HANDHELD GPS POINTS: Northing **Easting**

9015 410027.74 2672684.08 **9016** 410072.31 2672708.47

SUBSTRATE: Sandstone/siltstone **EXPOSURE:** Southern facing slope

DESCRIPTION OF FEATURE: The rock outcrop shown above is composed of layered

sandstone/siltstone rocks, which are weathered and sit on soft, sandy silt soil. Voids between and below the rocks are created

as erosion continues.



Looking Northeast

FEATURE TYPE: Rock Outcrop

GEOMETRIC DIMENSIONS: Length: 40 ft Height: 15 ft

LOCATION: Township: 8S Range: 39E Section: 36

HANDHELD GPS POINTS: Northing **Easting**

9017 410290.80 2673145.77 **9018** 410305.96 2673163.36 9019 410269.94 2673177.45

SUBSTRATE: Sandstone/siltstone **EXPOSURE:** Southern facing slope

DESCRIPTION OF FEATURE: The rock outcrop shown above is composed of layered

sandstone/siltstone rocks, which are weathered and sit on soft sandy silt soil. Voids between and below the rocks have been

created as erosion has continued.



Looking Northeast

FEATURE TYPE: Rock Outcrop

GEOMETRIC DIMENSIONS: Length: 190 ft Height: 5 ft

LOCATION: Township: 8S Range: 39E Section: 36

HANDHELD GPS POINTS: Northing **Easting**

9020 410387.77 2673323.47 **9021** 410287.22 2673484.36

SUBSTRATE: Sandstone/siltstone **EXPOSURE:** Southern facing slope

DESCRIPTION OF FEATURE: The small rock outcrop shown above is located on a relatively

flat hilltop. The sandstone/siltstone rock layer sits on erosive subsoil, which has eroded beneath the rock. The surrounding

area is vegetated with grass, sagebrush, and some trees.



Looking Northwest

FEATURE TYPE: Rock Outcrop

GEOMETRIC DIMENSIONS: Area of outcrop: 0.17 acres

LOCATION: Township: 8S Range: 39E Section: 36

HANDHELD GPS POINTS: Northing Easting **Northing Easting**

409769.40 2671018.17 **9063** 2670996.91 9061 409867.21 **9062** 409801.86 2671006.78 **9064** 409970.75 2670815.27

SUBSTRATE: Sandstone/siltstone **EXPOSURE:** Northern facing slope

DESCRIPTION OF FEATURE: Rock outcrops like the one shown above are very common in

this area. The layered, sandstone/siltstone rock layer sits at the top of a sandy silt slope. See the pictures on the following page

for additional views of this feature.



Photo: 1 17 06 29

Looking East



Photo: 1_17_06_30

Looking Northeast

Revised 4/06; Reference – South Fork Extension Amendment #00174

313D-T8SR39E36-66



Photo: 1_17_06_31

Looking Southwest



Photo: 1_17_06_32

Looking Southeast

FEATURE TYPE: Rock Outcrop

GEOMETRIC DIMENSIONS: Length: 70 ft Height: 10 ft

LOCATION: Township: 8S Range: 39E Section: 36

HANDHELD GPS POINTS: Northing Easting

9065 410267.55 2670743.63 **9066** 410251.50 2670811.33

SUBSTRATE: Sandstone/siltstone

EXPOSURE: Northern facing slope

DESCRIPTION OF FEATURE: The rock outcrop shown above is composed of layered

sandstone/siltstone rocks, which are weathered and are located in a flat area. The area is vegetated with grass, sagebrush and

some small trees.



Photo: 1_17_06_34

Looking Northeast

FEATURE TYPE: Rock Outcrop

GEOMETRIC DIMENSIONS: Length: 50 ft Height: 10 ft

LOCATION: Township: 8S Range: 39E Section: 36

HANDHELD GPS POINTS: Northing Easting

9069 410569.58 2670157.67 **9070** 410525.26 2670141.02

SUBSTRATE: Sandstone/siltstone

EXPOSURE: Southern facing slope

DESCRIPTION OF FEATURE: Rock outcrops like the one shown above are very common in

this area. The layered, sandstone/siltstone rock layer sits at the top of a sandy silt slope. Voids beneath and within the rock are

frequent in this feature.



Photo: 1 18 06 01

Looking North

FEATURE TYPE: Rock Outcrop

GEOMETRIC DIMENSIONS: Area of outcrop: 0.13 acres

LOCATION: Township: 8S Range: 39E Section: 36

HANDHELD GPS POINTS: Northing Easting

10001409225.622671009.9810002409187.512670959.5410003409222.272670906.7310004409294.322670878.56

SUBSTRATE: Sandstone/siltstone

EXPOSURE: Northern facing slope

DESCRIPTION OF FEATURE: The rock outcrop shown above is composed of tall

sandstone/siltstone rocks. Due to the composition of the rocks, they have eroded, leaving holes and other unique characteristics. The rocks in this feature are large and rounded. See the picture on the next page for another view of this feature.



Photo: 1 18 06 02

Looking North



Photo: 1_18_06_03

Looking West

FEATURE TYPE: Rock Outcrop

GEOMETRIC DIMENSIONS: Area of outcrop: 0.52 acres

LOCATION: Township: 8S Range: 39E Section: 36

HANDHELD GPS POINTS: Northing Easting

10005409400.292670771.7710006409541.872670637.9810007409536.012670457.3010008409430.042670564.09

SUBSTRATE: Sandstone/siltstone

EXPOSURE: Northern facing slope

DESCRIPTION OF FEATURE: The rock outcrop shown above consists of large,

sandstone/siltstone rocks that are located on a northern slope that is vegetated with grass, sagebrush and trees. The rocks within this feature are very weathered. The pictures on the next

page show additional views of this feature.



Photo: 1_18_06_04

Looking South



Photo: 1_18_06_0

Looking Northeast

Revised 4/06; Reference – South Fork Extension Amendment #00174

313D-T8SR39E36-73



Photo: 1 18 06 06

Looking North

FEATURE TYPE: Rock Outcrop

GEOMETRIC DIMENSIONS: Area of outcrop: 0.54 acres

LOCATION: Township: 8S Range: 39E Section: 36

HANDHELD GPS POINTS: Northing Easting

10009409569.112670352.8810010409606.392670377.5110011409525.152670121.7610012409670.072670091.22

SUBSTRATE: Sandstone/siltstone

EXPOSURE: Northern facing slope

DESCRIPTION OF FEATURE: This rock outcrop feature sits at the top of a slope consisting of

sandy silt soil. The large, rectangular rocks are common to this area. The surrounding area is sparsely vegetated with grass,

sagebrush, and small trees.



Looking North

FEATURE TYPE: Rock Outcrop

GEOMETRIC DIMENSIONS: Length: 50 ft Height: 10 ft

LOCATION: Township: 8S Range: 39E Section: 36

HANDHELD GPS POINTS: Northing **Easting**

10013 409900.10 2669308.63 **10014** 409898.43 2669257.01

SUBSTRATE: Scoria

EXPOSURE: Northern facing slope

DESCRIPTION OF FEATURE: Scoria caprocks like the one shown above are common across

the mine area. This feature has a fractured, jagged face and sits

at the top of a steep (greater than 3H:1V) slope.

Township 8S, Range 39E SECTION 36

Riparian Areas



Photo: 1_11_06_10

Looking Northwest

FEATURE TYPE: Riparian Area

GEOMETRIC DIMENSIONS: See attached topographic map

LOCATION: Township: 8S Range: 39E Section: 36

HANDHELD GPS POINTS: Northing **Easting**

6016 407091.93 2673265.41

SUBSTRATE: Not applicable

Drainage runs in a southerly direction **EXPOSURE:**

DESCRIPTION OF FEATURE: The drainage shown above travels through highly erosive sandy

silt soil. The bottom width of this feature varies and is generally

vegetated with grass and sagebrush.



Photo: 1_11_06_11

Looking Northwest

FEATURE TYPE: Riparian Area

GEOMETRIC DIMENSIONS: See attached topographic map

LOCATION: Township: 8S Range: 39E Section: 36

HANDHELD GPS POINTS: Northing **Easting 6017** 407829.02 2671362.80

SUBSTRATE: Not applicable

EXPOSURE: Drainage runs in a southerly direction

DESCRIPTION OF FEATURE: The drainage shown above has a channel with a bottom width of

approximately 15 feet that is vegetated with grass and

sagebrush. The surrounding hills vary from steep to rolling.



Looking North

FEATURE TYPE: Riparian Area

See attached topographic map **GEOMETRIC DIMENSIONS:**

LOCATION: Township: 8S Range: 39E Section: 36

HANDHELD GPS POINTS: Northing **Easting**

6018 407979.60 2670944.46

SUBSTRATE: Not applicable

EXPOSURE: Drainage runs in a southerly direction

DESCRIPTION OF FEATURE: The hills at the head of this channel have slopes that are steep

(greater than 3H:1V) and are composed of sandy silt soil. Towards the mouth of the channel, the bottom width is approximately ten to twenty feet wide and is vegetated with

grass and sagebrush.



Photo: 1_11_06_13

Looking North

FEATURE TYPE: Riparian Area

GEOMETRIC DIMENSIONS: See attached topographic map

LOCATION: Township: 8S Range: 39E Section: 36

HANDHELD GPS POINTS: Northing Easting

6019 408044.08 2669668.45

SUBSTRATE: Not applicable

EXPOSURE: Drainage runs in a southerly direction

DESCRIPTION OF FEATURE: The drainage shown above has a channel with a bottom width of

approximately 15 feet that is vegetated with grass and sagebrush. The surrounding hills vary from steep to rolling.



Photo: 1_11_06_27

Looking South

FEATURE TYPE: Riparian Area

GEOMETRIC DIMENSIONS: See attached topographic map

LOCATION: Township: 8S Range: 39E Section: 36

HANDHELD GPS POINTS: Northing Easting

6056 407725.19 2671198.20

SUBSTRATE: Not applicable

EXPOSURE: Drainage runs in a northerly direction

DESCRIPTION OF FEATURE: This drainage has a channel with a wide bottom. The vegetation

in this area consists of grass, sagebrush and sparse trees. The

surrounding hills vary from steep to rolling.



Photo: 1_11_06_29

Looking North

FEATURE TYPE: Riparian Area

GEOMETRIC DIMENSIONS: See attached topographic map

LOCATION: Township: 8S Range: 39E Section: 36

HANDHELD GPS POINTS: Northing **Easting**

6061 407502.77 2671988.40

SUBSTRATE: Not applicable

EXPOSURE: Drainage runs in a northerly direction

DESCRIPTION OF FEATURE: This large drainage has a wide, rounded geometry. The bottom

is vegetated with grass, sagebrush and some small trees. This

drainage is a tributary to Pearson Creek.



Photo: 1_11_06_30

Looking Southwest

FEATURE TYPE: Riparian Area

GEOMETRIC DIMENSIONS: See attached topographic map

LOCATION: Township: 8S Range: 39E Section: 36

HANDHELD GPS POINTS: Northing **Easting 6062** 406710.66 2673879.94

SUBSTRATE: Not applicable

EXPOSURE: Drainage runs in a northerly direction

DESCRIPTION OF FEATURE: This draw has dense vegetation consisting of grass, trees and

some sagebrush. The channel bottom is generally narrow over

its length. This drainage is a tributary to Pearson Creek.



Photo: 1_16_06_28

Looking Southwest

FEATURE TYPE: Riparian Area

GEOMETRIC DIMENSIONS: See attached topographic map

LOCATION: Township: 8S Range: 39E Section: 36

HANDHELD GPS POINTS: Northing Easting

8072 409958.46 2673358.12

SUBSTRATE: Not applicable

EXPOSURE: Drainage runs in a northerly direction

DESCRIPTION OF FEATURE: This drainage is a tributary draw to South Fork Spring Creek.

The channel bottom varies from five to 30 feet in width. The vegetation of the channel consists of grass and sagebrush, but for much of its length the bottom consists of scoria and siltstone.

Township 8S, Range 39E SECTION 36

Other Features

Section 17.24.313 Addendum D

OTHER FEATURE: O_0005



Photo: 1_11_06_14

Looking Northwest

FEATURE TYPE: Cutbank

GEOMETRIC DIMENSIONS: Length: 85 ft Height: 20 ft

LOCATION: Township: 8S Range: 39E Section: 36

HANDHELD GPS POINTS: Northing Easting

6020 408132.87 2669368.42 **6021** 408175.51 2669333.44 **6022** 408144.77 2669285.34

SUBSTRATE: Sandy silt

EXPOSURE: Southern facing slope

DESCRIPTION OF FEATURE: This headcut is within the Pearson Creek drainage. The large

size and steep face provides holes and habitat for birds and other animals. The soft sandy silt is highly erosive and will

continue to erode as flows pass through this drainage.

OTHER FEATURE: O_0009



Photo: 1_11_06_23

Looking Southeast

FEATURE TYPE: Cutbank

GEOMETRIC DIMENSIONS: Length: 230 ft Height: 40 ft

LOCATION: Township: 8S Range: 39E Section: 36

HANDHELD GPS POINTS: Northing Easting

6045 408175.46 2669106.06 **6046**¹ 408113.01 2669092.57 **6047** 408054.09 2669301.20

This point is located in Township 8S, Range 39E, Section

35.

SUBSTRATE: Silty sand

EXPOSURE: Northern facing slope

DESCRIPTION OF FEATURE: As shown in the picture above, this cutbank is adjacent to

Pearson Creek. This feature has a large amount of holes in the soft sandy silt material. There is a small number of juniper trees

growing near this feature.

OTHER FEATURE: O_0010



Photo: 1_11_06_24

Looking Southeast

FEATURE TYPE: Cutbank

GEOMETRIC DIMENSIONS: Length: 90 ft Height: 15 ft

LOCATION: Township: 8S Range: 39E Section: 36

HANDHELD GPS POINTS: Northing Easting

6048 408018.52 2669441.89 **6049** 407971.81 2669464.07 **6050** 408006.78 2669530.12

SUBSTRATE: Sandy silt

EXPOSURE: Northern facing slope

DESCRIPTION OF FEATURE: This headcut is within the Pearson Creek drainage. The large

size and steep face provides holes and habitat for birds and other animals. The soft sandy silt is highly erosive and will

continue to erode as flows pass through this drainage.

Section 17.24.313 Addendum D

OTHER FEATURE: O_0011



Looking Southeast

FEATURE TYPE: Cutbank

GEOMETRIC DIMENSIONS: Length: 150 ft Height: 30 ft

LOCATION: Township: 8S Range: 39E Section: 36

HANDHELD GPS POINTS: Northing **Easting Northing Easting**

6057 407594.25 2671659.84 **6059** 407518.31 2671680.39 **6058** 407521.28 2671659.62 **6060** 407516.93 2671750.21

SUBSTRATE: Sandy silt

EXPOSURE: Northern facing slope

DESCRIPTION OF FEATURE: This headcut is within the Pearson Creek drainage. The large

size and steep face provides holes and habitat for birds and other animals. The soft sandy silt is highly erosive and will

continue to erode as flows pass through this drainage.