Township 8S, Range 39E SECTION 26

Township 8S, Range 39E SECTION 26

Cliff Features



Photo: 1_18_06_13

Looking Southwest

FEATURE TYPE: Cliff

GEOMETRIC DIMENSIONS: Length: 80 ft Height: 20 ft

LOCATION: Township: 8S Range: 39E Section: 26

HANDHELD GPS POINTS: Northing Easting Northing Easting

10029 411014.50 2667670.72 **10031** 411049.28 2667617.92

10030 411086.55 2667642.55

SUBSTRATE: Sandstone

EXPOSURE: Northern facing slope

DESCRIPTION OF FEATURE: The cliff feature shown above consists of weathered sandstone

rock. The erosion of the face of the cliff has created holes and pockets. This feature is located at the top of a soft sandy silt slope. The pictures on the following page show additional views

of this feature.



Photo: 1 18 06 14

Looking West



Photo: 1 18 06 15

Looking South



Photo: 1_18_06_32

Looking South

FEATURE TYPE: Cliff

GEOMETRIC DIMENSIONS: Length: 80 ft Height: 15 ft

LOCATION: Township: 8S Range: 39E Section: 26

HANDHELD GPS POINTS: Northing Easting

10074 412250.33 2668664.20 **10075** 412176.62 2668640.75


SUBSTRATE: Sandstone/siltstone

EXPOSURE: Northern facing slope

DESCRIPTION OF FEATURE: The weathered face of this sandstone/siltstone rock feature

creates potential habitat. The rock is layered and has a jagged face. This outcropping occurs in an area vegetated with

sagebrush and grass.



Looking Southeast

Cliff **FEATURE TYPE:**

GEOMETRIC DIMENSIONS: Length: 115 ft Height: 15 ft

LOCATION: Township: 8S Range: 39E Section: 26

HANDHELD GPS POINTS: Northing **Easting**

10082 411594.42 2668685.41 **10083** 411559.64 2668738.21 **10084** 411561.31 2668789.83

SUBSTRATE: Sandstone/siltstone **EXPOSURE:** Northern facing slope

DESCRIPTION OF FEATURE: The cliff feature shown above is located on a northern slope

vegetated with grass, sagebrush and some small trees. The weathered rocks within this feature have holes and areas for

protection.



Looking North

FEATURE TYPE: Cliff

GEOMETRIC DIMENSIONS: Length: 60 ft Height: 10 ft

LOCATION: Township: 8S Range: 39E Section: 26

HANDHELD GPS POINTS: Northing Easting

11015 412290.41 2665606.67 **11016** 412352.77 2665617.58

SUBSTRATE: Sandstone/siltstone **EXPOSURE:** Southern facing slope

DESCRIPTION OF FEATURE: The small cliff feature shown above is a unique feature created

by weathering and erosion. The hard sandstone/siltstone rock sits on a softer sandy material, which continually erodes beneath the rock layer. This feature also is composed of rocks that

appear layered.



Looking West

FEATURE TYPE: Cliff

GEOMETRIC DIMENSIONS: Length: 500 ft Height: 10 ft

Range: 39E LOCATION: Township: 8S Section: 26

HANDHELD GPS POINTS: Northing Easting

> **11020** 412648.65 2664835.62 **11021** 412632.66 2664792.22

SUBSTRATE: Sandstone/siltstone **EXPOSURE:** Southern facing slope

DESCRIPTION OF FEATURE: The cliff shown above is a small cliff feature. Within the crevices

and the small overhang, various holes appeared to provide protection for animals. This feature is located adjacent to a small

draw.



Looking North

Photo: 1_23_06_28

FEATURE TYPE: Cliff

GEOMETRIC DIMENSIONS: Length: 860 ft Height: 25 ft

LOCATION: Township: 8S Range: 39E Section: 26

HANDHELD GPS POINTS: Northing Easting Northing Easting

11060 411583.45 2668910.54 **11063** 412028.43 2668909.06 **11061** 411769.77 2668806.34 **11064** 412112.04 2669125.95

11062 411879.23 2668694.29

¹ This point is located in Township 8S, Range 39E, Section 25.

SUBSTRATE: Sandstone/siltstone

EXPOSURE: Northern facing slope

DESCRIPTION OF FEATURE: The cliff shown above is a large feature. Although a majority of

this feature has a solid rock face with significant vertical height, a small portion toward the center of the cliff appears more like a rock outcrop. The face of the feature above has many holes and overhangs for habitat. Within the portion that resembles an outcrop, there are many areas between and below the rocks for protection. The pictures on the following pages show additional

views of this feature.




Photo: 1_23_06_29

Looking Northwest



Photo: 1 23 06 30

Looking Southeast



Photo: 1_23_06_31

Looking South




Photo: 1_23_06_32

Looking South

Township 8S, Range 39E SECTION 26

Rock Outcrop Features



Looking East

FEATURE TYPE: Rock Outcrop

GEOMETRIC DIMENSIONS: Area of outcrop: 0.05 acres

LOCATION: Township: 8S Range: 39E Section: 26

HANDHELD GPS POINTS: Northing **Easting**

 410987.22 2667955.80 410989.72 2668033.22 410954.11 2668060.21 410952.44 2668008.59

SUBSTRATE: Sandstone/siltstone **EXPOSURE:** Northern facing slope

DESCRIPTION OF FEATURE: The rock outcrop shown above is located in an area vegetated

with grass, sagebrush and some small trees. Due to the layout of the feature, voids have been created between and beneath

the sandstone/siltstone rocks.



Photo: 1 18 06 16

Looking Southwest

FEATURE TYPE: Rock Outcrop

GEOMETRIC DIMENSIONS: Area of outcrop: 0.78 acres

LOCATION: Township: 8S Range: 39E Section: 26

HANDHELD GPS POINTS: Northing Easting

10033411012.842667619.1010034411113.002667331.6710035410935.802667492.4010036410757.762667627.33

SUBSTRATE: Sandstone/siltstone

EXPOSURE: Northern facing slope

DESCRIPTION OF FEATURE: This rock outcrop is located on sandy silt subsoil, which is highly

erosive. The rocks are relatively flat and are scattered along the slope. Areas beneath some rocks have been eroded, leaving

overhangs and voids.



Looking Northeast

FEATURE TYPE: Rock Outcrop

GEOMETRIC DIMENSIONS: Length: 200 ft Width: 20 ft

LOCATION: Township: 8S Range: 39E Section: 26

HANDHELD GPS POINTS: Northing **Easting**

10037 410846.28 2666978.56 **10038** 410767.58 2666800.25

SUBSTRATE: Sandstone/siltstone **EXPOSURE:** Northern facing slope

DESCRIPTION OF FEATURE: The sandstone/siltstone rock outcrop shown above occurs in an

area that has a high population of sagebrush. The flat, rectangular rocks are stacked in manner that leaves void areas.




Photo: 1_18_06_18

Looking West

FEATURE TYPE: Rock Outcrop

GEOMETRIC DIMENSIONS: Area of outcrop: 1.28 acres

LOCATION: Township: 8S Range: 39E Section: 26

HANDHELD GPS POINTS: Northing **Easting**

10039 411372.10 2666315.71 411291.74 2666085.78 411325.69 2666007.18 411657.80 2666125.66

SUBSTRATE: Sandstone/siltstone **EXPOSURE:** Northern facing slope

DESCRIPTION OF FEATURE: The rock outcrop shown above is located on a moderately

sloped, north facing hill. The rocks are generally low-lying and

consist of layered sandstone/siltstone rocks.



Looking Northeast

FEATURE TYPE: Rock Outcrop

GEOMETRIC DIMENSIONS: Area of outcrop: 0.15 acres

LOCATION: Township: 8S Range: 39E Section: 26

HANDHELD GPS POINTS: Northing **Easting**

 411533.65 2666801.38 411497.21 2666802.56 411612.35 2666979.69 411648.78 2666978.51

SUBSTRATE: Scoria

EXPOSURE: Southern facing slope

DESCRIPTION OF FEATURE: The scoria outcrop feature shown above consists of lichen

covered scoria rocks at the top of a hill. Outcrops like this are

common across the mine area.



Looking Northeast

FEATURE TYPE: Rock Outcrop

GEOMETRIC DIMENSIONS: Length: 40 ft Height: 10 ft

LOCATION: Township: 8S Range: 39E Section: 26

HANDHELD GPS POINTS: Northing Easting

10047 411691.05 2667158.00 **10048** 411728.32 2667182.63

SUBSTRATE: Sandstone/siltstone **EXPOSURE:** Northern facing slope

DESCRIPTION OF FEATURE: The sandstone/siltstone rock outcrop shown above is layered

and very weathered. Erosion of the soil beneath the rocks has

created overhangs and voids.



Looking Northeast

FEATURE TYPE: Rock Outcrop

GEOMETRIC DIMENSIONS: Length: 35 ft Height: 20 ft

LOCATION: Township: 8S Range: 39E Section: 26

HANDHELD GPS POINTS: Northing Easting

10049 411513.01 2667292.92 **10050** 411549.45 2667291.75

SUBSTRATE: Scoria

EXPOSURE: Southern facing slope

DESCRIPTION OF FEATURE: The scoria outcrop feature shown above consists of lichen

covered scoria rocks at the top of a hill. Outcrop likes this are common across the mine area. However, this scoria outcrop is

taller than most of the other outcrops.



Looking Northwest

FEATURE TYPE: Rock Outcrop

GEOMETRIC DIMENSIONS: Length: 380 ft Width: 30 ft

LOCATION: Township: 8S Range: 39E Section: 26

HANDHELD GPS POINTS: Northing Easting

10051 411800.37 2667154.47 **10052** 411993.38 2667484.10

SUBSTRATE: Sandstone/siltstone **EXPOSURE:** Southern facing slope

DESCRIPTION OF FEATURE: The sandstone/siltstone rock outcrop shown above consists of

layered rock on sandy silt subsoil. Animals have utilized the soft soil underneath the rocks by digging holes and using the outcrop

as protection.



Photo: 1 18 06 23

Looking East

FEATURE TYPE: Rock Outcrop

GEOMETRIC DIMENSIONS: Length: 60 ft Height: 10 ft

LOCATION: Township: 8S Range: 39E Section: 26

HANDHELD GPS POINTS: Northing Easting

10053 411848.45 2667514.61 **10054** 411813.68 2667567.41

SUBSTRATE: Sandstone/siltstone

EXPOSURE: Northern facing slope

DESCRIPTION OF FEATURE: The face of the rock outcrop shown above is very fractured and

jagged. The sandstone/siltstone rock has been weathered along

the length of the feature. It sits on a sandy silt subsoil.



Photo: 1_18_06_24

Looking North

FEATURE TYPE: Rock Outcrop

GEOMETRIC DIMENSIONS: Length: 45 ft Height: 15 ft

LOCATION: Township: 8S Range: 39E Section: 26

HANDHELD GPS POINTS: Northing Easting

10055411896.552667874.7510056411895.712667848.9410057411932.152667847.77

SUBSTRATE: Sandstone/siltstone, sand, and silt

EXPOSURE: Northern facing slope

DESCRIPTION OF FEATURE: The rock outcrop feature shown above sits on a mound of soft,

sandy silt soil. The rocks have outcropped on the western side and on the top of this small mound. Animals have utilized the

soft soil by digging holes beneath the rocks in this feature.



Looking Southeast

FEATURE TYPE: Rock Outcrop

GEOMETRIC DIMENSIONS: Length: 35 ft Height: 5 ft

LOCATION: Township: 8S Range: 39E Section: 26

HANDHELD GPS POINTS: Northing Easting

10058 412005.03 2667845.41 **10059** 411968.59 2667846.59

SUBSTRATE: Sandstone/siltstone **EXPOSURE:** Northern facing slope

DESCRIPTION OF FEATURE: The rock outcrop shown above consists of large, layered

sandstone/siltstone rocks. The depth of these rocks is approximately five feet. The rocks sit on sandy silt soil and are

surrounded by sparse vegetation.



Looking Northeast

FEATURE TYPE: Rock Outcrop

GEOMETRIC DIMENSIONS: Length: 35 ft Height: 10 ft

LOCATION: Township: 8S Range: 39E Section: 26

HANDHELD GPS POINTS: Northing **Easting**

10060 412043.14 2667895.85 **10061** 412079.58 2667894.68

SUBSTRATE: Sandstone/siltstone **EXPOSURE:** Northern facing slope

DESCRIPTION OF FEATURE: This feature consists of stacked, sandstone/siltstone rocks. The

rocks are flat, thin and small. This feature contains holes below

and within its face.



Looking North

FEATURE TYPE: Rock Outcrop

GEOMETRIC DIMENSIONS: Length: 110 ft Height: 15 ft

LOCATION: Township: 8S Range: 39E Section: 26

HANDHELD GPS POINTS: Northing **Easting**

10063 412110.19 2667712.84 **10064** 412143.30 2667608.43

SUBSTRATE: Sandstone/siltstone **EXPOSURE:** Southern facing slope

DESCRIPTION OF FEATURE: This feature consists of layered, sandstone/siltstone rocks. The

rocks are flat and thin. This feature contains holes below and

within its face.



Photo: 1_18_06_29

Looking East

FEATURE TYPE: Rock Outcrop

GEOMETRIC DIMENSIONS: Length: 110 ft Height: 5 ft

LOCATION: Township: 8S Range: 39E Section: 26

HANDHELD GPS POINTS: Northing Easting

10066 412260.11 2667837.17 **10067** 412369.43 2667833.64


SUBSTRATE: Sandstone/siltstone, and scoria

EXPOSURE: Northern facing slope

DESCRIPTION OF FEATURE: The rock outcrop shown above is located on the side of a steep

(greater than 3H:1V) hill. The sandstone/siltstone rocks have been exposed by erosion at mid-height of the slope. The

thickness of the rocks is approximately five feet.



Looking East

FEATURE TYPE: Rock Outcrop

GEOMETRIC DIMENSIONS: Length: 60 ft Width: 10 ft

LOCATION: Township: 8S Range: 39E Section: 26

HANDHELD GPS POINTS: Northing **Easting**

10068 412456.47 2668270.02 **10069** 412421.69 2668322.81

SUBSTRATE: Sandstone/siltstone **EXPOSURE:** Northern facing slope

DESCRIPTION OF FEATURE: The small rock outcrop shown above consists of a

sandstone/siltstone rock layer that is approximately two feet in thickness. Pieces of the rock layer that have broken free lie on

the adjacent slope.



Photo: 1 18 06 31

Looking West

FEATURE TYPE: Rock Outcrop

GEOMETRIC DIMENSIONS: Area of outcrop: 0.04 acres

LOCATION: Township: 8S Range: 39E Section: 26

HANDHELD GPS POINTS: Northing **Easting**

 412210.55 2668562.15 412209.72 2668536.34 412245.33 2668509.35 412282.60 2668533.98

SUBSTRATE: Scoria

EXPOSURE: Northern facing slope

DESCRIPTION OF FEATURE: The scoria outcrop feature shown above consists of lichen

covered scoria rocks at the top of a hill. Outcrops like this are

common across the mine area.



Photo: 1_18_06_34

Looking West

FEATURE TYPE: Rock Outcrop

GEOMETRIC DIMENSIONS: Length: 210 ft Height: 5 ft

LOCATION: Township: 8S Range: 39E Section: 26

HANDHELD GPS POINTS: Northing Easting

10077 411985.25 2668362.75 **10078** 411799.72 2668265.41

SUBSTRATE: Sandstone/siltstone

EXPOSURE: Southern facing slope

DESCRIPTION OF FEATURE: The rock outcrop shown above is located on a moderately

sloped, southern facing hill. The rocks are generally low-lying

and consist of layered sandstone/siltstone rocks.




Photo: 1_18_06_35

Looking East

FEATURE TYPE: Rock Outcrop

GEOMETRIC DIMENSIONS: Area of outcrop: 0.11 acres

LOCATION: Township: 8S Range: 39E Section: 26

HANDHELD GPS POINTS: Northing Easting

10079411553.812668557.5510080411485.932668714.7610081411557.982668686.59

SUBSTRATE: Sandstone/siltstone

EXPOSURE: Northern facing slope

DESCRIPTION OF FEATURE: The rock outcrop shown above is located in an area vegetated

with grass, sagebrush and small trees. The rocks are large, rounded and scattered over the area. Voids between and below

the rocks are frequent in this feature.



Looking North

FEATURE TYPE: Rock Outcrop

GEOMETRIC DIMENSIONS: Length: 200 ft Height: 10 ft

LOCATION: Township: 8S Range: 39E Section: 26

HANDHELD GPS POINTS: Northing Easting

11002 412568.03 2665845.74 **11003** 412371.09 2665846.92

SUBSTRATE: Sandstone/siltstone **EXPOSURE:** Northern facing slope

DESCRIPTION OF FEATURE: The rock outcrop shown above travels along the top of a hill

overlooking a small draw. This feature is composed of siltstone/sandstone rock and overlies sandy silt subsoil. Over the length of the feature there are areas where the rocks are large and heavily populated and areas where the rocks are

smaller and less populated.



Looking South

FEATURE TYPE: Rock Outcrop

GEOMETRIC DIMENSIONS: Area of outcrop: 0.04 acres

LOCATION: Township: 8S Range: 39E Section: 26

HANDHELD GPS POINTS: Northing **Easting**

11004 411345.04 2665588.02 **11005** 411319.12 2665575.93 **11006** 411466.37 2665504.02

SUBSTRATE: Sandstone/siltstone **EXPOSURE:** Northern facing slope

DESCRIPTION OF FEATURE: This feature is composed of siltstone/sandstone rock and

overlies sandy silt subsoil. Several rocks like the one shown above are scattered over the small area to form this outcrop. These rocks are layered and weathered. They appear in an area

of thick vegetative cover on a northern slope.



Looking North

FEATURE TYPE: Rock Outcrop

GEOMETRIC DIMENSIONS: Area of outcrop: 0.20 acres

LOCATION: Township: 8S Section: 26 Range: 39E

HANDHELD GPS POINTS: Northing **Easting** Northing **Easting**

411813.43 2665066.57 **11009** 411877.13 2665232.45 11007 11008 2665068.10 **11010** 411831.83 411846.31 2665298.50

Scoria SUBSTRATE:

EXPOSURE: Southern facing slope

DESCRIPTION OF FEATURE: The scoria outcrop shown above is located adjacent to a small

tributary draw to South Fork Spring Creek. This feature is located on the bank north of the channel bottom. The scoria in this outcrop is very large and in some instances extends as high as 15 feet. The surface of the scoria is covered with green

lichens.



Looking Southwest

FEATURE TYPE: Rock Outcrop

GEOMETRIC DIMENSIONS: Area of outcrop: 0.07 acres

LOCATION: Township: 8S Section: 26 Range: 39E

HANDHELD GPS POINTS: Northing Easting Northing **Easting**

411884.85 2665586.14 **11013** 412085.28 2665693.36 11011 11012 411944.07 2665612.66 **11014** 412078.73 2665716.83

Siltstone/sandstone SUBSTRATE: **EXPOSURE:** Southern facing slope

DESCRIPTION OF FEATURE: This feature is composed of siltstone/sandstone rock and

overlies sandy silt subsoil. The rocks are very low-lying and are highly populated along the channel bank. Some of the rocks are

also in the channel bottom.



Looking North

FEATURE TYPE: Rock Outcrop

GEOMETRIC DIMENSIONS: Length: 200 ft Height: 5 ft

LOCATION: Township: 8S Range: 39E Section: 26

HANDHELD GPS POINTS: Northing Easting

11017 412395.74 2665251.94 **11018** 412601.46 2665296.99

SUBSTRATE: Siltstone/sandstone **EXPOSURE:** Northern facing slope

DESCRIPTION OF FEATURE: The rock outcrop feature shown above does not have significant

vertical size; however, the feature is very long and contains a lot of areas beneath and between the rocks. The hard, sandstone/siltstone rock layer sits on soft sandy silt subsoil.



Looking North

FEATURE TYPE: Rock Outcrop

GEOMETRIC DIMENSIONS: Length: 20 ft Height: 10 ft

LOCATION: Township: 8S Range: 39E Section: 26

HANDHELD GPS POINTS: Northing **Easting**

11019 412894.29 2665101.56

SUBSTRATE: Siltstone/sandstone **EXPOSURE:** Southern facing slope

DESCRIPTION OF FEATURE: The rock outcrop consists of an overhang that is located on soft,

sandy silt soil. The top of the feature is completely exposed, which is why it is not considered a cliff feature. The outcrop faces a small draw that is a tributary to South Fork Spring Creek.

Only one survey point was included to give the location.



Looking North

FEATURE TYPE: Rock Outcrop

GEOMETRIC DIMENSIONS: Length: 90 ft Height: 5 ft

LOCATION: Township: 8S Range: 39E Section: 26

HANDHELD GPS POINTS: Northing Easting

11022 412398.63 2665114.92 **11023** 412489.31 2665099.09

SUBSTRATE: Siltstone/sandstone **EXPOSURE:** Northern facing slope

DESCRIPTION OF FEATURE: The rock outcrop shown above is typical for this area. It is

located at the top of a steep hill, to a small draw. The rock outcrop creates voids within and below the rocks. This feature

has a long, narrow geometry.



Looking West

FEATURE TYPE: Rock Outcrop

GEOMETRIC DIMENSIONS: Area of outcrop: 0.55 acres

LOCATION: Township: 8S Range: 39E Section: 26

HANDHELD GPS POINTS: Northing Easting Northing **Easting**

411942.54 2664656.81 **11026** 411846.30 2664499.73 11024 412000.01 11025 2664515.46 **11027** 411732.01 2664575.74

SUBSTRATE: Siltstone/sandstone **EXPOSURE:** Southern facing slope

DESCRIPTION OF FEATURE: The rock outcrop shown above is located on a moderately

sloped hill. The sandstone/siltstone rocks within this outcrop are very flat and rectangular. The rocks vary in size from small to

large.



Looking Northeast

FEATURE TYPE: Rock Outcrop

GEOMETRIC DIMENSIONS: Area of outcrop: 130 square feet

LOCATION: Township: 8S Range: 39E Section: 26

HANDHELD GPS POINTS: Northing Easting Northing **Easting**

413087.67 2663739.09 **11059** 413080.13 2663731.58 11057

413075.24 11058 2663692.99

SUBSTRATE: Siltstone/sandstone **EXPOSURE:** Southern facing slope

DESCRIPTION OF FEATURE: The rock outcrop shown above is located on a hill composed of

sandy silt material. The formation of the rocks in this feature

creates voids between and below the outcrop.

Township 8S, Range 39E SECTION 26

Riparian Areas



Photo: 1_18_06_28

Looking Southwest

FEATURE TYPE: Riparian Area

GEOMETRIC DIMENSIONS: See attached topographic map

LOCATION: Township: 8S Range: 39E Section: 26

HANDHELD GPS POINTS: Northing Easting 10065 412294.05 2667758.57

SUBSTRATE: Not Applicable

EXPOSURE: Drainage runs in a northerly direction

DESCRIPTION OF FEATURE: This small draw has a channel bottom that varies in width and is

vegetated with grass, sagebrush and some small trees. The

surrounding hills are rolling to moderately steep.



Looking Southeast

FEATURE TYPE: Riparian Area

GEOMETRIC DIMENSIONS: See attached topographic map

LOCATION: Township: 8S Range: 39E Section: 26

HANDHELD GPS POINTS: Northing **Easting**

10076 411996.09 2668698.26

SUBSTRATE: Not Applicable

EXPOSURE: Drainage runs in a northerly direction

DESCRIPTION OF FEATURE: This large draw has a wide channel bottom that is vegetated with

grass, sagebrush and some small trees. The drainage is a

tributary to South Fork Spring Creek.



Looking Southwest

FEATURE TYPE: Riparian Area

GEOMETRIC DIMENSIONS: See attached topographic map

LOCATION: Township: 8S Range: 39E Section: 26

HANDHELD GPS POINTS: Northing **Easting**

11001 412548.89 2665704.27

SUBSTRATE: Not Applicable

EXPOSURE: Drainage runs in a northerly direction

DESCRIPTION OF FEATURE: This drainage is a tributary to South Fork Spring Creek. The

draw has a wide bottom and is bordered by moderately sloped hills. The channel bottom is vegetated with grass, sagebrush

and small trees.



Looking North

FEATURE TYPE: Riparian Area

GEOMETRIC DIMENSIONS: See attached topographic map

LOCATION: Township: 8S Range: 39E Section: 26

HANDHELD GPS POINTS: Northing **Easting**

17007 413970.42 2668500.08

SUBSTRATE: Not Applicable

EXPOSURE: Drainage runs in a southerly direction

DESCRIPTION OF FEATURE: This drainage is a tributary to South Fork Spring Creek. The

draw has a wide bottom and is vegetated with grass and

sagebrush.

Township 8S, Range 39E SECTION 26

Other Features

OTHER FEATURE: O_0023



Looking Northwest

FEATURE TYPE: Cutbank

GEOMETRIC DIMENSIONS: Length: 120 ft Height: 20 ft

LOCATION: Township: 8S Range: 39 E Section: 26

HANDHELD GPS POINTS: Northing Easting

17005¹ 413450.27 2668997.40 17006 413527.76 2668912.22

This point is located in Township 8S, Range 39E, Section 25

SUBSTRATE: Sandy Silt

EXPOSURE: Southern facing slope

DESCRIPTION OF FEATURE: This cutbank is located on the South Fork Spring Creek. The

face of the feature has been eroded by flows down this channel. This feature has a layer of sandstone/siltstone at the very top of the cut. See the picture on the following page for another view of

this feature.

OTHER FEATURE: O_0023



Photo: 2 2 06 05

Looking North